




Riparian Health Action Plan (RHAP)









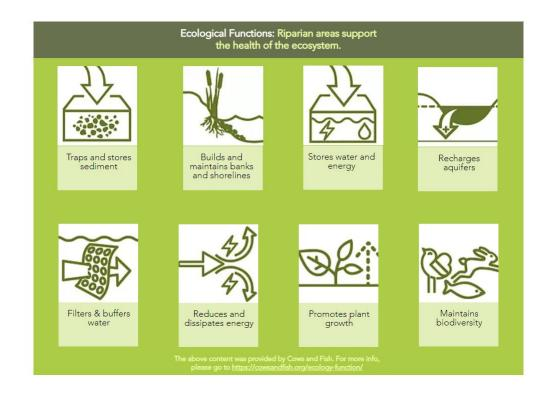
Integrated Watershed Management Plan for the North Saskatchewan River in Alberta

- North Saskatchewan Watershed Alliance

Indicators of Watershed Health

North Saskatchewan Watershed Alliance Metrics chosen for the State of the North Saskatchewan Watershed Report. **Indicator Category** Metric Land Use Riparian health Linear development (roads, seismic, pipelines, etc.) Land use inventory Livestock density Wetland inventory Water Quality Surface water quality index (AENV model) E. coli Phosphorus (TP, SRP) Pesticides Water allocations by sector Water Quantity Groundwater extraction **Biological Indicator** Aquatic macrophytes Fish (population estimates) Vegetation types (Alberta Vegetation Inventory) Benthic invertebrates

Riparian Importance



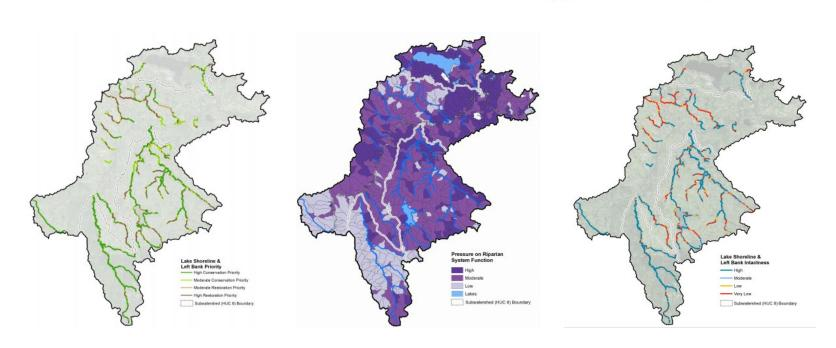
Riparian Health Unknown in NSR



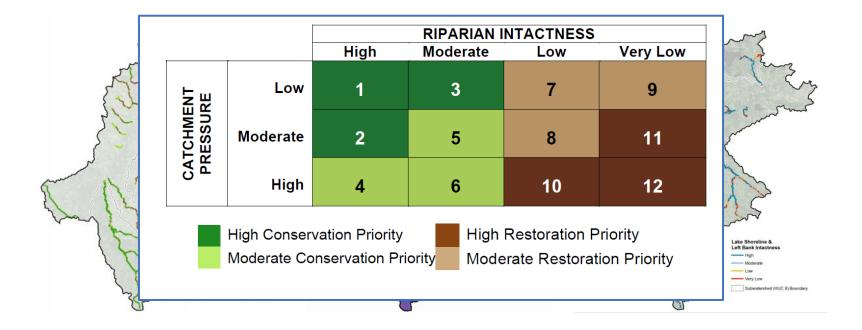
copectively.

Watershed	Area (km²)	Lake shoreline length (km)	Small stream length (km)	Large river length (km)	Total shoreline length (lentic & lotic) (km)	Shoreline density (Total length/ area) (km/km ²)
Athabasca River	144,406	29,855	125,484	5,364	160,703	1.11
Beaver River	17,775	7,075	10,963	355	18,392	1.03
Hay/Great Slave	65,245	33,090	65,789	3,091	101,970	1.56
IVIIIK	11,885	3,097	13,922	433	17,452	1.47
North Saskatchewan	92,799	41,123	70,757	2,926	114,805	1.24
Poaco/Clave River	211,070	05,011	170,025	0,700	201,000	1.33
South Saskatchewan	116,781	26,636	104,618	4,944	136,199	1.17
Provincial total	662,961	236,520	570,457	26,911	833,889	1.26

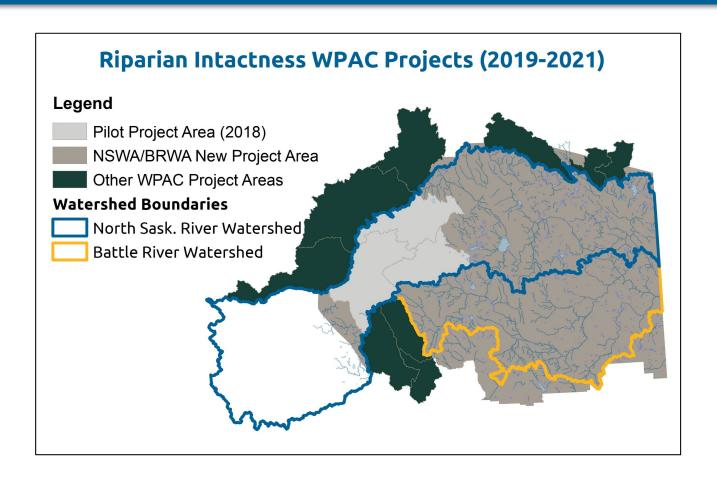
The Data



The Data



Data Expansion Projects



Riparian Areas in the IWMP

Watershed Management Direction 3.3: Maintain and restore riparian areas

Actions:

3.3.1


Complete an inventory and assess the condition of riparian areas in the NSR watershed.

3.3.2

Municipalities, in consultation with landowners groups and other stakeholders, are encouraged to develop riparian set-back guidelines which exceed provincial regulations.

3.3.3

Develop incentive and support programs (financial and expertise) to enable and assist landowners to retain naturally-occurring riparian areas, restore damaged riparian areas and replant riparian vegetation on their own land.



Riparian Health Action Plan



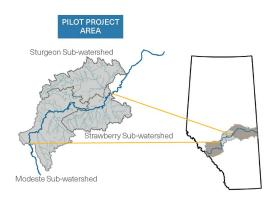
- 1.Data project (pilot)
- 2.Data expansion project
- 3.Briefing Notes
- 4. Municipal summaries (inter-WPAC)

- 1.Landowner Assessment
- 2.Set-back Calculator
- 3. Riparian Health Targets
- 4. Riparian Literature Review
- 5. Riparian Strategy

- 1. Riparian Web-portal
- 2.BMP Projects
- 3. Riparian Videos

Phase 2 Projects

- 1. Riparian Strategy
- 2.Landowner Assessment
- 3. Set-back Calculator
- 4. Riparian Health Targets
- 5. Riparian Literature Review

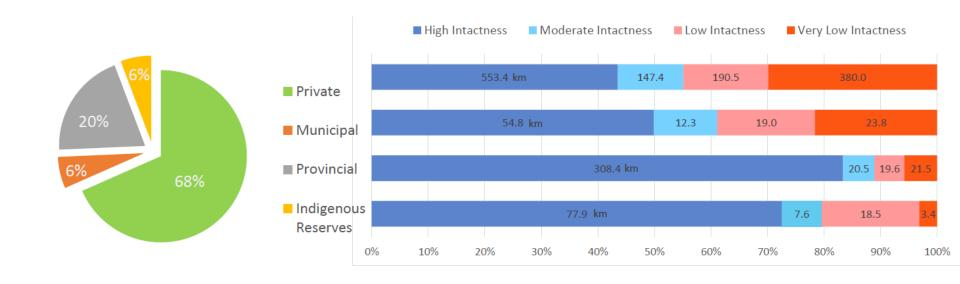




Riparian Strategy (Draft)

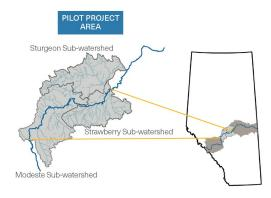
"Riparian lands in the North Saskatchewan watershed are recognized as critical for protecting our source waters and for maintaining the water quality, quantity and aquatic health of the North Saskatchewan River and its tributaries, as well as other waterbodies (lakes, wetlands, etc.) in the watershed. As such, riparian areas are identified and protected from the risks associated with development"

Land Ownership Type




Phase 2 Projects


- 1. Riparian Strategy
- 2.Landowner Assessment
- 3. Set-back Calculator
- 4. Riparian Health Targets
- 5. Riparian Literature Review








RHAP Communication Material










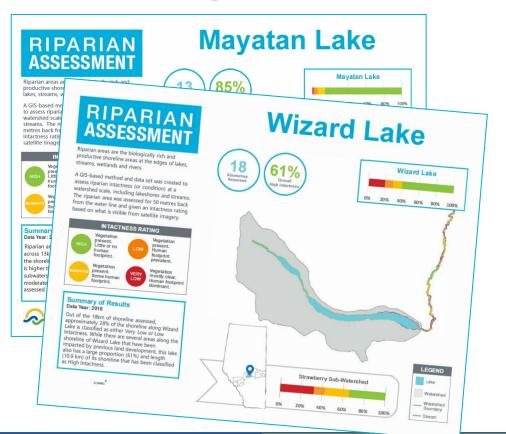




Sub-watershed Report Cards

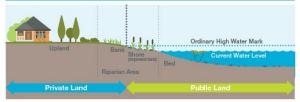
Waterbody Report Card

Page 1



Page 2





How can you improve the health of your riparian area?

- Leave your shoreline natural—don't remove any plants, grasses or aquatic vegetation as they all play an important role in keeping your lake healthy.
- If your shoreline has been cleared of vegetation, replant with native plants as much as possible and watch for invasive species. Report as appropriate.
- Learn more about the health of your riparian area
- For larger areas, create a management plan to improve the intactness of the riparian area over time
- More resources are available at alberta.ca search
 "riperian"



Municipal Report Card

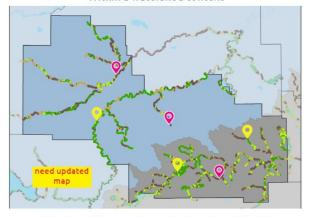
LSA County: Intactness Intactness is a measure of riparian condition at What is a broad scale (watershed or region) o Measures how natural habitat has been altered Intactness? or impaired by human activity Measures the quantity of natural, woody, and human footprint using satellite data Intactness Results for LSA County lakes had 75%+ High Intactness assessed in LSA LSA County Intactness Overall

LSA County: Catchment Pressure

What is

o Coarse indicator of what pressures exist on the landscape that impact riparian health

Conservation & Restoration Priorities: Within a watershed context



LSA's Top 3 Conservation & Restoration Priorities

Restoration (2)

- · Lake: Sandy Lake
- · Named Creek: Toad Creek
- Unnamed Creek: Unnamed Creek #15
- Conservation (*)
- Lake: Toad Lake
- Named Creek: Kilini Creek
- Unnamed Creek: Unnamed Creek #12

Next steps to conserve or restore impacted or impaired riparian habitats:

- Educate and encourage stewardship of riparian
- 2 Develop policies at the municipal level for land management
- Provide monetary incentives for private landowners to
- Secure and conserve riparian or conservation groups

I added this. Thoughts?

conserve riparian habitats

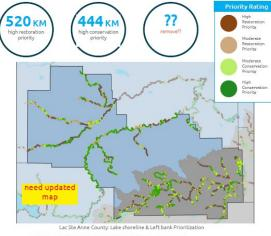
habitats through land trusts

LSA County: Prioritization

What is **Prioritization?**

- Combines intactness scores and pressure scores to highlight which riparian areas are most affected by landscape pressures
- Conservation efforts are prioritized where riparian intactness is high and landscape pressures are low
- Restoration efforts are prioritized where riparian intactness is low and landscape pressures are high

Prioritization Results for LSA County



LSA County Prioritization Overall



Draft Template

Phase 3 Projects

Watershed Management Direction 3.3: Maintain and restore riparian areas

Actions:

3.3.1


Complete an inventory and assess the condition of riparian areas in the NSR watershed.

3.3.2

Municipalities, in consultation with landowners groups and other stakeholders, are encouraged to develop riparian set-back guidelines which exceed provincial regulations.

3.3.3

Develop incentive and support programs (financial and expertise) to enable and assist landowners to retain naturally-occurring riparian areas, restore damaged riparian areas and replant riparian vegetation on their own land.









Webportal



Three key purposes:

- Riparian data access x2
- Resources
- Projects on the ground

Riparian Data Access (x2)





1. Public

Limited zoom

Summarization tools

Access intactness

View projects on the round



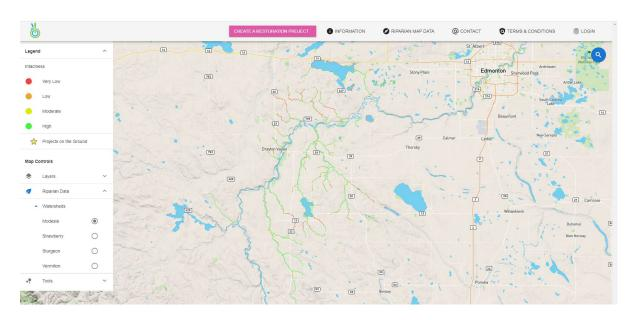
2. Administrator

Unlimited zoom

Summarization tools

Access intactness, pressure, prioritization

Upload projects on the ground







Check it out!

Riparian Videos

Series of Riparian videos

- Riparian 101
- Landowner Projects
- Riparian Web-portal how-to
- Riparian areas "from above"





Special Thanks

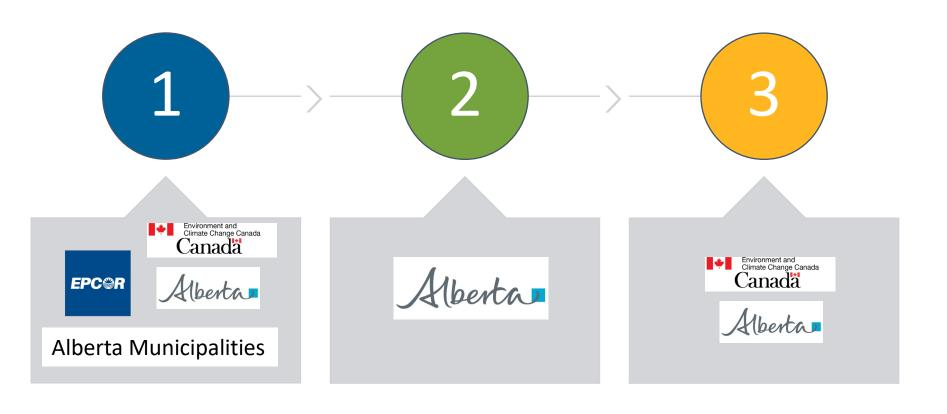


- 1. Fiera Biological (data creation)
- 2.Headwaters Alliance (reviewing)
- 3.Sturgeon Alliance (reviewing)

- 1. Michelle Gordy (GIS)
- 2. Rachel Bootsma (Literature review)
- 3. Dr. Wanhong Yang (target Modelling)
- 4. Petra Rowell (Riparian Strategy)

- 1. Devon Cairns (web-portal)
- 2. Heather Marshall (web-portal)
- 3. Arin McFarlane-Dyer, Janine Higgins, Andre (education material)
- 4. Norine Ambrose (education)
- 5. Battle River WA (Riparian Videos, communications)

Funding



NGO Riparian Network











Conserving Alberta's Wild Side



Network of Riparian Organizations













