



Lands for Prosperity Program September 2022

Vision Statement

The Lands for Prosperity Program creates opportunities for Louis Bull Tribe to meaningfully connect with the land and develop economic opportunities with jobs and revenue.

This will be achieved through maximizing economic opportunity of over 11,000 acres of off-reserve lands and includes regenerative land management, addressing food security and food sovereignty through agriculture and integration of Indigenous knowledge, culture and teachings.

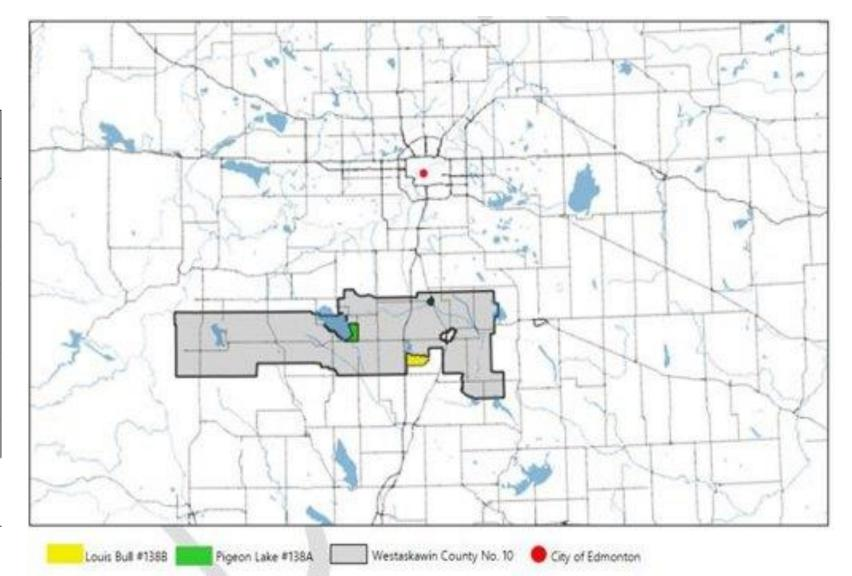
We value and respect the knowledge of the Louis Bull Tribal Elders and Knowledge Keepers as their guidance elevates and enriches the Lands for Prosperity Program now and into the future.

Land, water Leaving a Respecting plants & legacy for Mother animals are future Earth generations sacred



Summary of LBT off-reserve land use

Current Us age	%	Acres
Crop	24%	2,681
Hay	1%	142
Pasture	30%	3,421
Forest	36%	4,014
Other	<mark>9%</mark>	<mark>974</mark>
Total Acres		11,232





Protection of lands for traditional use


- Healing the lands so that medical plants can grow and be used in prayer and ceremony
- Restoration of natural areas, rivers and streams so that it can be used by LBT to connect to land



Climate Resilience – ability to prepare, recover from and adapt to changing climate

Well Being (water and food security) Natural
Systems &
Respecting
Mother Earth

Economic Sustainability Traditional
Knowledge &
Community
Prepartdness



Aquatic Habitat Assessment

- Louis Bull lands are within the Battle river and Gull Lake Watersheds
- Battle River has cultural significance for the Maskwacis Cree Nations
- Assessment of riparian and aquatic health to better understand restorations needs
- Restoration of these lands will provide opportunity for Louis Bull citizens to practice treaty rights within this culturally significant watershed.





Building capacity with LBT people -Riparian Health Assessment Training day





Importance of including Indigenous Traditional Knowledge

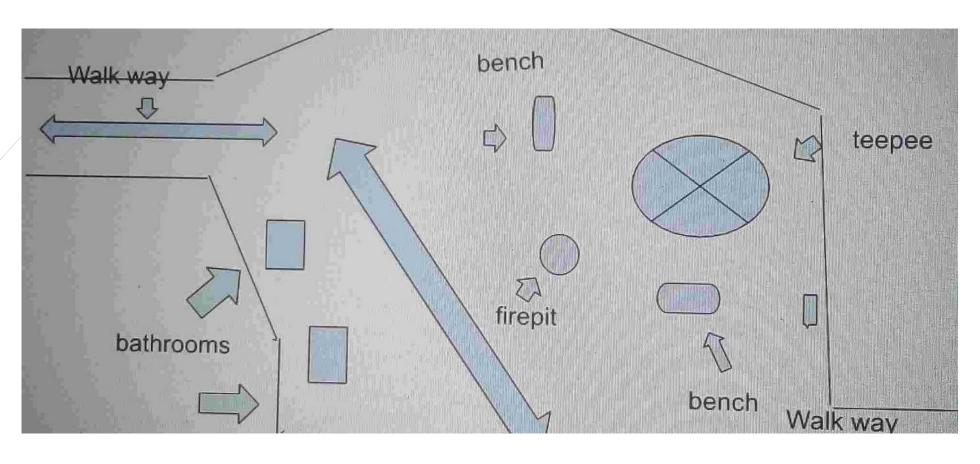
LBT Living Classroom

- educate and excite people about nature, Indigenous knowledge and culture
- Built by Louis Bull citizens
- Open to the public and designed to assist educators in teaching youth about wetlands and their cultural and environmental significance







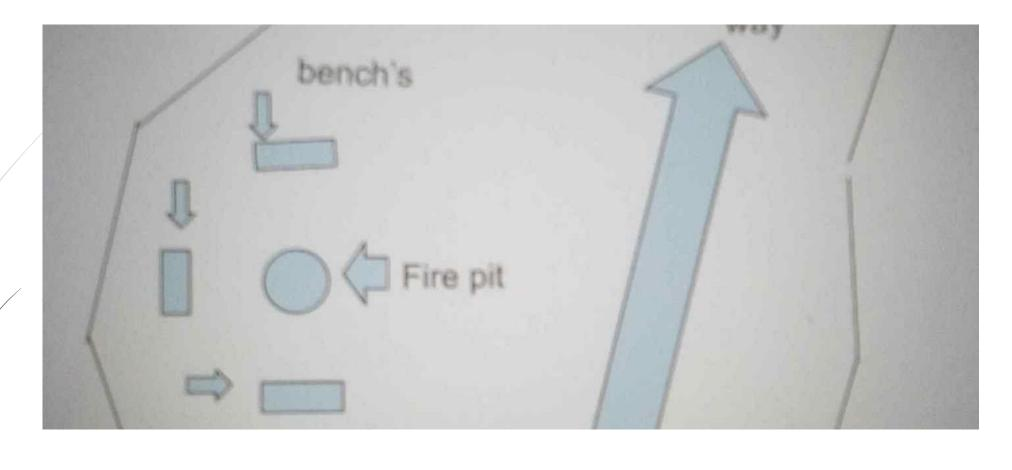


Site map – common area 2









Common area 1








Employment opportunities

Retained Louis Bull Citizens to design and develop the site

Lunch program is an added value











Trail ways











Living Classroom

- Interactive signage
- Signs designed by local artisans
- Collaborative effort with Solstice Environmental, the Battle River Watershed Alliance and First Nations Technical Advisory Group
- Supports reconciliation within the County of Wetaskiwin the classroom will be open for student field trips for youth from Ponoka, Wetaskiwin, Maskwacis and the surrounding area



THANK YOU

CONTACT

Elaine Deschamps, LBT, Youth Education Coordinator elaine@louisbulltribe.ca

Melanie Daniels, LBT Consultation Manager melaine@louisbulltribe.

